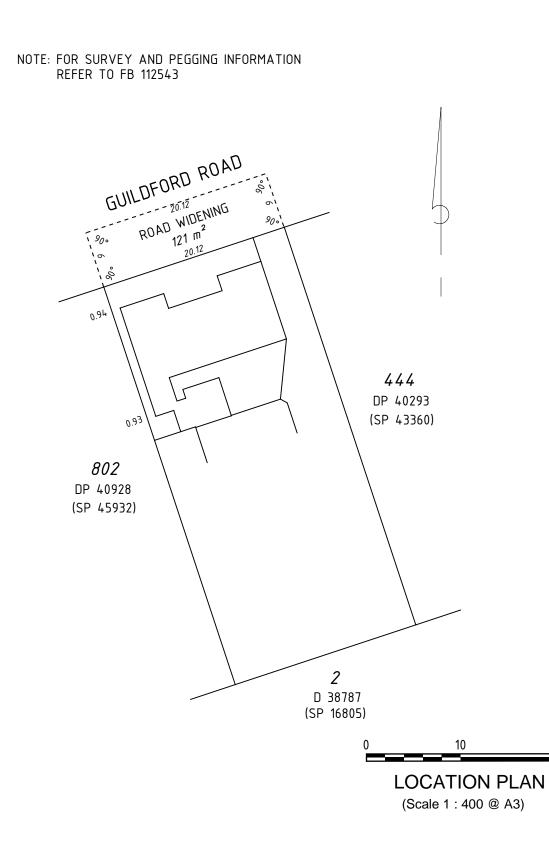
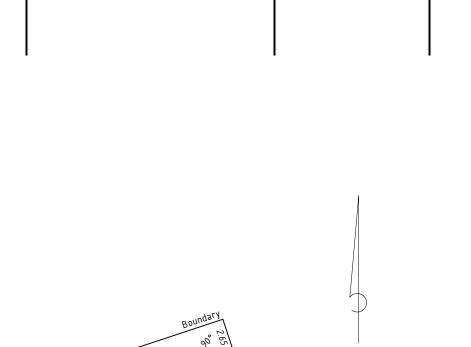
## STRATA PLAN **EXAMPLE 54** SHEET OF SHEETS TENURE TYPE Freehold PLAN OF **RE-SUBDIVISION - TYPE 4** OF LOT 1 & COMMON PROPERTY ON STRATA PLAN 51777 CERTIFICATE OF TITLE LOCAL GOVERNMENT FIELD RECORD NAME OF SCHEME ADDRESS OF PARCEL SCHEME BY-LAWS YES NO SURVEY CERTIFICATE - Regulation 54 hereby certify that this plan is accurate and is a correct representation of the -(a) \*Survey; and /or (b) \*Calculations from measurements recorded in the field records. I\* delete if inapplicable] undertaken for the purposes of this plan and that it complies with the relevant written law(s) in relation to which it is lodged. LICENSED SURVEYOR DATE **EXAMINED** PLANNING APPROVAL PLANNING AUTHORITY (WAPC or MRA) REFERENCE Delegated under S.16 P&D Act 2005 IN ORDER FOR DEALINGS SUBJECT TO FOR REGISTRAR OF TITLES DATE PLAN APPROVED INSPECTOR OF PLANS AND SURVEYS DATE (S. 18 Licensed Surveyors Act 1909) **REGISTERED** APP LIC ATION REGISTRAR OF TITLES DATE

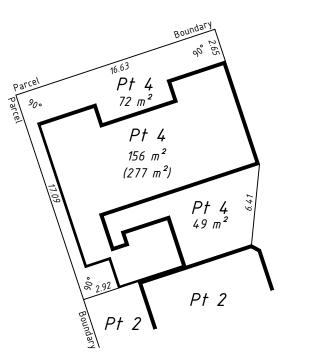
Landgate



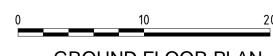


DATE

**AUTHORISED BY** 



**AMENDMENT** 



**GROUND FLOOR PLAN** 

(Scale 1:300 @ A3)

DISTANCES ARE TO THE EXTERNAL SURFACE OF THE BUILDING WALLS, UNLESS OTHERWISE STATED.

WHERE 2 LOTS HAVE A COMMON OR PARTY WALL OR HAVE BUILDINGS ON THEM WHICH ARE JOINED, THE CENTRE PLANE OF THAT WALL, OR THE PLANE AT WHICH THEY ARE JOINED, IS THE BOUNDARY.

## ON THIS SHEET ONLY:

VER.

THE STRATUM OF THE LOTS EXTENDS BETWEEN 8 METRES BELOW AND 10 METRES ABOVE THE UPPER SURFACE LEVEL OF THE GROUND FLOOR OF THE BUILDING ON LOT 4 AND INCLUDES THE CUBIC SPACE ABOVE AND BELOW THE BUILDINGS ON THE LOTS INCLUDING WHERE COVERED.

UNDER SCHEDULE 2A, CLAUSE 3AB OF THE STRATA TITLES ACT 1985, THE BOUNDARIES OF THE LOTS OR PARTS OF THE LOTS WHICH ARE BUILDINGS SHOWN ON THE STRATA PLAN ARE THE EXTERNAL SURFACES OF THOSE BUILDINGS