Plan Information		
Tenure Type	Freehold	
Plan Type	Strata Plan	
Plan Purpose	Redefinition of Boundaries	
Revised Parent T		
LOT 614 ON DEPOSI	TED PLAN 75512	
Strata Scheme D	etails	
Scheme Name	91 LEACH HIGHWAY KEWDALE	
Scheme By-laws	NO	
Plan Examined		
Plan Examined Examined		Date
		Date
Examined		Date
Examined Registered		Date
Examined		Date
Examined Registered		Date
Examined Registered		Date
Examined Registered Application	Registrar of Titles	
Examined Registered	Registrar of Titles	Date
Examined Registered Application	Registrar of Titles	
Examined Registered Application	Registrar of Titles	
Examined Registered Application	Registrar of Titles	

Survey Details	
Compiled From	DP 75512
Declared as Special Survey Area	No

Survey and Plan Notation

REDEFINITION OF PARENT PARCEL AFTER TAKING OF PORTION OF THE COMMON PROPERTY NOW CONTAINED IN LOT 614 ON DEPOSITED PLAN 75512 - SEE DOC. XXx

Survey Certificate - Regulation 4 Compiled Plan

Ι,

hereby certify that this plan is accurate and is a correct representation of the -

- (a) is a correct and accurate representation of the survey(s) of the subject land ; and
- (b) is in accordance with the relevant law in relation to which it is lodged.

Licensed Surveyor	Date

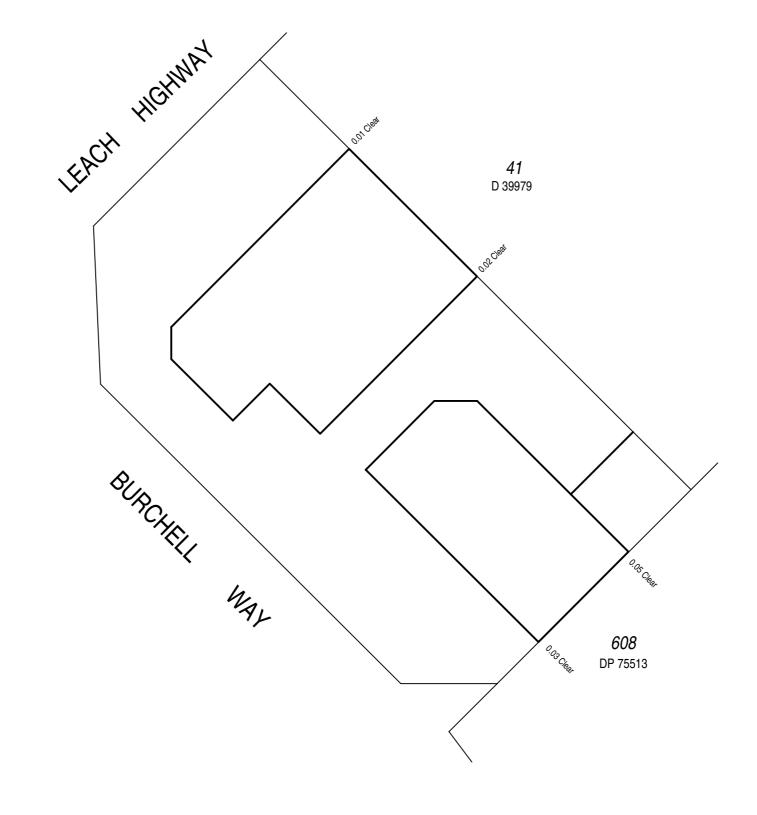
Survey Organisation

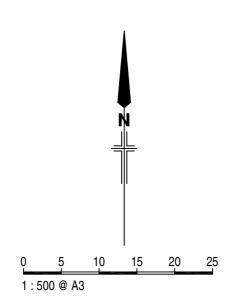
Name	Ххх
Address	Xxx
Phone	Xxx
Fax	Xxx
Email	Xxx
Reference	Xxx





SHEET	SHEETS	VERSION NUMBER	STRATA PLAN
1 оғ	2	2	EXAMPLE 61









2

PLAN OF LOT 40 PORTION OF SWAN LOCATION STRATA PLAN 34 ON DIAGRAM 39979. **EXAMPLE 61** CERTIFICATE OF TITLE VOLUME: 1610 FOLIO: 45 LOCAL AUTHORITY CITY OF BELMONT OFFICE USE ONLY LOCALITY KEWDALE INDEX PLAN BG34(2) 18.22 NAME OF BUILDING 91 LEACH HIGHWAY, KEWDALE. LODGED 14 · 2 · 95 8/6/1 NAME OF BODY CORPORATE EXAMINED .../3-3-95 (IF STRATA PLAN OF SUBDIVISION OR CONSOLIDATION) REGISTERED 14-2-95 App. F805183 ADDRESS FOR SERVING OF 91 LEACH HIGHWAY, NOTICES ON COMPANY KEWDALE. 6105. REGISTRAR OF TITLES 41 HIGHWAY 005 clear SEE SHEETS 104 003 clear LEACH BURCHELL WAY Scale 1 : 500 **OFFICE USE ONLY** SCHEDULE OF UNIT **ENTITLEMENT** CERTIFICATE OF LICENSED VALUER **CURRENT Cs. of TITLE** LOT UNIT VOL. FOL. GARY CATLIN being a Licensed **ENTITLEMENT** No. Valuer licensed under the Land Valuers Licensing Act 1 17 1978 do hereby certify that the unit entitlement of each 2034 - 187 Lot, as stated in the schedule bears in relation to the 2 aggregate unit entitlement of all Lots delineated on the 17 2034 - 188 strata plan a proportion not greater than 5 per cent more or 5 per cent less than the proportion that the capital value of 3 17 2034-189 that Lot bears to the aggregate capital value of all the Lots delineated on the plan. 4 9 2034 - 190 5 13 2034-19/ 6 13 2034 - 192 7 14 2034-193 16-12-1994 Date

Signed

02181/5/91-2M-S/7652


100

AGGREGATE

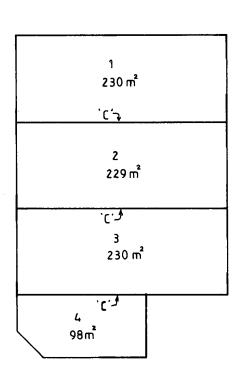
SHEET No. 1 OF 1 SHEETS

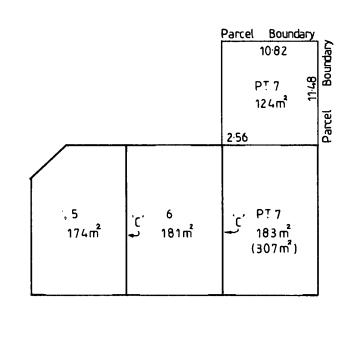
STRATA PLAN No. EXAMPLE 61.

GROUND FLOOR



'C'-CENTRE-LINE OF COMMON WALL IS BOUNDARY.





EXTERNAL FACES OF THE WALLS ARE THE BOUNDARIES OF THE LOTS AND THE PART LOT COMPRISING THE BUILDINGS, UNLESS OTHERWISE STATED.

STRATA OF THE PART LOT EXTERNAL TO THE BUILDING EXTENDS BETWEEN 1 METRE BELOW AND 10 METRES ABOVE THE UPPER SURFACE LEVEL OF THE GROUND FLOOR OF THE BUILDING ON LOT 7.

CA6

		ES		-	:	:						EX	<u>AM</u>	<u>PL</u>	Ε 6	61
RAR OF TITLES		SIGNATURE OF REGISTRAR of TITI								z						
REGISTRAR		REGIST'D	DD/MM/YYYY							CANCELLATION						
		INSTRUMENT NUMBER	W#####							CA						
		NATURE	TAKING ORDER													
'A' OF STRATA PLAN NO.	SCHEDULE OF REGISTERED PROPRIETORS	REGISTERED PROPRIETOR	614 ON DEPOSITED PLAN 75512. VOL. FOL.						SCHEDULE OF ENCUMBRANCES, ETC.	PARTICULARS REGIST'D REGISTRAR of TITLES	2					
ANNEXURE			LOT							INSTRUMENT URE NUMBER						
			PORTIONS COMPRISED IN							INSTR	Notice					

NOTE: ENTRIES RULED THROUGH AND AUTHENTICATED BY THE SIGNATURE OF THE REGISTRAR OF TITLES ARE CANCELLED

