STRATA PLAN	
EXAMPLE 19	
SHEET 1 OF 7 SHEETS	
TENURE TYPE Freehold	
PLAN OF	
CERTIFICATE OF TITLE	
LOCAL GOVERNMENT	
FIELD RECORD	
NAME OF SCHEME	
ADDRESS OF PARCEL	
SCHEME BY-LAWS YES	
SURVEY CERTIFICATE - Regulation	54
hereby certify that this plan is accurate and is a correct representation of the - (a) *Survey; and /or (b) *Calculations from measurements recorded in the f	ield
records, I* delete if inapplicable]	
undertaken for the purposes of this plan and that it complies with the relevant written law(s) in relation to which it is lodged.	
LICENSED SURVEYOR	DATE
EXAMINED	
	DATE
ENDORSEMENT CERTIFICATE WAPO Ref: Delegated to LGA Strata Title: Act 1985 - Section 15(4)	
CERTIFICATE ENDORSING STRATA PLAN OR AMENDMENT OF A STRATA PLAN BY WESTERN AUSTRALIAN PLANNING COMMISSION It is hereby certified that the occonditional approval of the subdivision has been granted by the Western Australian Planning Commission pursuant to section 15(4) of the STitles Act 1985.	า
FOR THE WESTERN AUSTRALIAN PLANNING COMMISSION	ΔΤΕ

Lot	Total Area	Floors	Sheets	
1	170	B, G	2, 3	
2	137	B, G	2, 3	
3	141	B, G	2, 3	
4	155	B, G	2, 3	
5	166	B, 1	2, 4	
6	132	B, 1	2, 4	
7	136	B, 1	2, 4	
8	150	B, 1	2, 4	
9	168	B, 2	2, 5	
10	132	B, 2	2, 5	
11	136	B, 2	2, 5	
12	153	B, 2	2, 5	
13	168	В, 3	2, 6	
14	133	B, 3	2, 6	
15	134	В, 3	2, 6	
16	153	В, 3	2, 6	
17	170	B, 4	2, 7	
18	132	B, 4	2, 7	
19	134	B, 4	2, 7	
20	154	B, 4	2, 7	

DATOD ON NO. OF THE THE PARTY OF THE

VER.

AMENDMENT

AUTHORISED BY

DATE

INTERESTS AND NOTIFICATIONS

SUBJECT	PURPOSE	STATUTORY REFERENCE	ORIGIN	LAND BURDENED	BENEFIT TO	COMMENTS
6	EASEMENT (SEWERAGE)	SEC 27A of the TP & D ACT, REG 6	D 99840	LOT 17 AND COMMON PROPERTY	WATER CORPORATION	

PLANNING COMMISSION

IN ORDER FOR DEALINGS

SUBJECT TO

FOR REGISTRAR OF TITLES DATE

PLAN APPROVED

INSPECTOR OF PLANS AND SURVEYS (S. 18 Licensed Surveyors Act 1909) DATE

REGISTERED

APPLICATION

GOVERNMENT OF WESTERN AUSTRALIA



DATE REGISTRAR OF TITLES SEAL HELD BY LANDGATE IN DIGITAL FORMAT ONLY

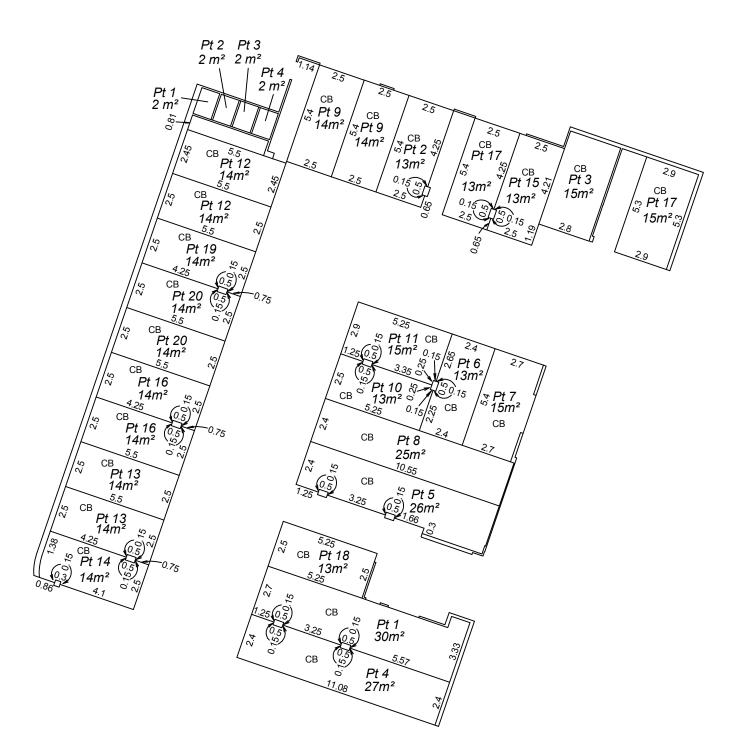
SHEET 2 OF 7 SHEETS

THE BOUNDARIES OF THE LOTS OR PARTS OF THE LOTS WHICH ARE BUILDINGS SHOWN ON THE STRATA PLAN ARE THE INNER SURFACES OF THE WALLS, THE UPPER SURFACE OF THE FLOOR AND THE UNDER SURFACE OF THE CEILING, UNDER SECTION 3(2)(a) OF THE STRATA TITLES ACT 1985.

THE STRATUM OF THE PART LOTS EXTERNAL TO THE BUILDING (CARBAYS - CB) EXTENDS BETWEEN THE UPPER SURFACE OF THEIR FLOOR TO THE UNDER SIDE OF THEIR CEILING.

ALL ANGLES 90° UNLESS STATED OTHERWISE.

ALL DISTANCES MEASURED FROM OUTSIDE FACE OF WALLS.



1:200 @A3 0 2.5 5 7.5 10

BASEMENT FLOOR PLAN

SHEET 3 OF 7 SHEETS

THE BOUNDARIES OF THE LOTS OR PARTS OF THE LOTS WHICH ARE BUILDINGS SHOWN ON THE STRATA PLAN ARE THE INNER SURFACES OF THE WALLS, THE UPPER SURFACE OF THE FLOOR AND THE UNDER SURFACE OF THE CEILING, UNDER SECTION 3(2)(a) OF THE STRATA TITLES ACT 1985.

AND, WHERE APPLICABLE,

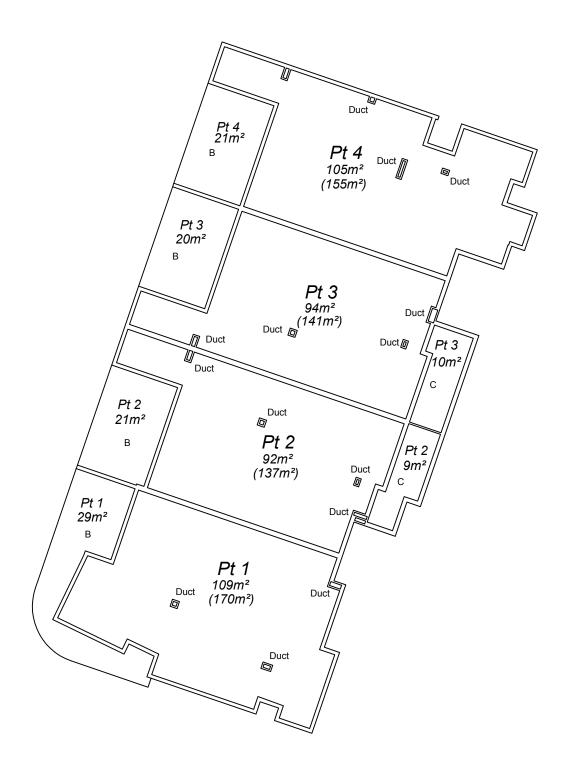
THE BOUNDARIES OF THE PART LOTS WHICH ARE BALCONIES (B) AND COURTYARDS (C) ARE THE INNER SURFACE OF THE WALLS AND EDGE OF CONCRETE WHERE APPLICABLE.

THE STRATUM OF THE BALCONIES (B) EXTENDS FROM THE UPPER SURFACE OF THE BALCONY FLOOR TO THE PROLONGATION OF THE UNDERSIDE OF THE CEILING OF THEIR RESPECTIVE ADJOINING PART LOT, EXCEPT WHERE COVERED.

THE STRATUM OF THE COURTYARDS (C) EXTENDS FROM THE UPPER SURFACE OF THE COURTYARD FLOOR TO THE PROLONGATION OF THE UNDERSIDE OF THE CEILING OF THEIR RESPECTIVE ADJOINING PART LOT, EXCEPT WHERE COVERED.

ALL ANGLES 90° UNLESS STATED OTHERWISE.

ALL DISTANCES MEASURED FROM OUTSIDE FACE OF WALLS.



1:200 @A3 0 2.5 5 7.5 10 GROUND FLOOR PLAN

SHEET 4 OF 7 SHEETS

THE BOUNDARIES OF THE LOTS OR PARTS OF THE LOTS WHICH ARE BUILDINGS SHOWN ON THE STRATA PLAN ARE THE INNER SURFACES OF THE WALLS, THE UPPER SURFACE OF THE FLOOR AND THE UNDER SURFACE OF THE CEILING, UNDER SECTION 3(2)(a) OF THE STRATA TITLES ACT 1985.

AND, WHERE APPLICABLE,

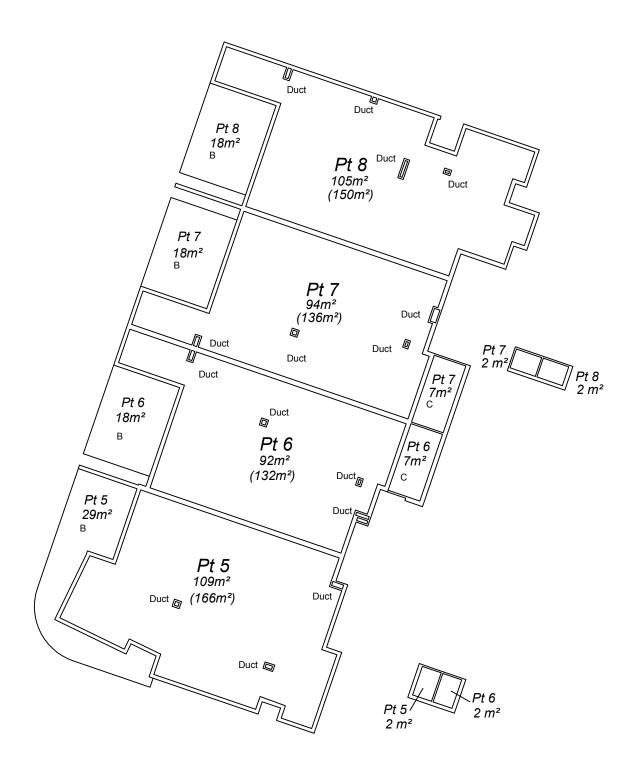
THE BOUNDARIES OF THE PART LOTS WHICH ARE BALCONIES (B) AND COURTYARDS (C) ARE THE INNER SURFACE OF THE WALLS AND EDGE OF CONCRETE WHERE APPLICABLE.

THE STRATUM OF THE BALCONIES (B) EXTENDS FROM THE UPPER SURFACE OF THE BALCONY FLOOR TO THE PROLONGATION OF THE UNDERSIDE OF THE CEILING OF THEIR RESPECTIVE ADJOINING PART LOT, EXCEPT WHERE COVERED.

THE STRATUM OF THE COURTYARDS (C) EXTENDS FROM THE UPPER SURFACE OF THE COURTYARD FLOOR TO THE PROLONGATION OF THE UNDERSIDE OF THE CEILING OF THEIR RESPECTIVE ADJOINING PART LOT, EXCEPT WHERE COVERED.

ALL ANGLES 90° UNLESS STATED OTHERWISE.

ALL DISTANCES MEASURED FROM OUTSIDE FACE OF WALLS.





SHEET 5 OF 7 SHEETS

THE BOUNDARIES OF THE LOTS OR PARTS OF THE LOTS WHICH ARE BUILDINGS SHOWN ON THE STRATA PLAN ARE THE INNER SURFACES OF THE WALLS, THE UPPER SURFACE OF THE FLOOR AND THE UNDER SURFACE OF THE CEILING, UNDER SECTION 3(2)(a) OF THE STRATA TITLES ACT 1985.

AND, WHERE APPLICABLE,

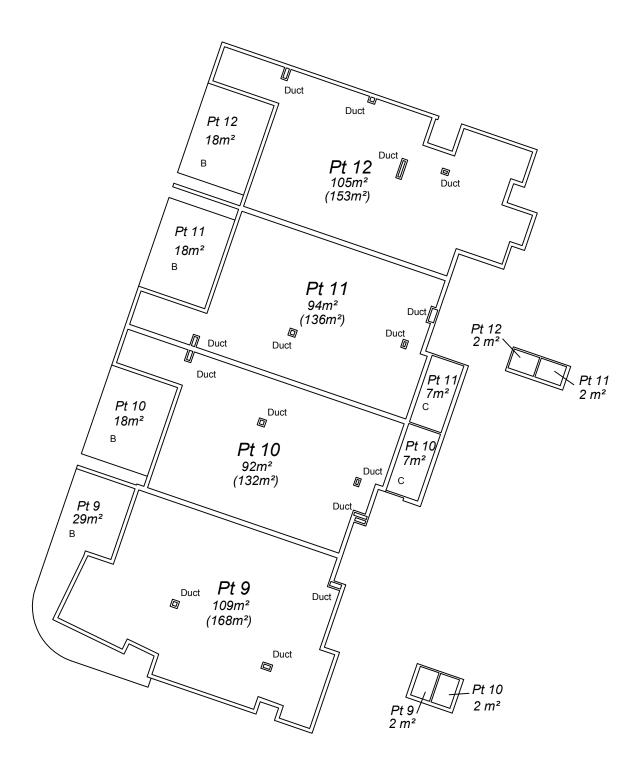
THE BOUNDARIES OF THE PART LOTS WHICH ARE BALCONIES (B) AND COURTYARDS (C) ARE THE INNER SURFACE OF THE WALLS AND EDGE OF CONCRETE WHERE APPLICABLE.

THE STRATUM OF THE BALCONIES (B) EXTENDS FROM THE UPPER SURFACE OF THE BALCONY FLOOR TO THE PROLONGATION OF THE UNDERSIDE OF THE CEILING OF THEIR RESPECTIVE ADJOINING PART LOT, EXCEPT WHERE COVERED.

THE STRATUM OF THE COURTYARDS (C) EXTENDS FROM THE UPPER SURFACE OF THE COURTYARD FLOOR TO THE PROLONGATION OF THE UNDERSIDE OF THE CEILING OF THEIR RESPECTIVE ADJOINING PART LOT, EXCEPT WHERE COVERED.

ALL ANGLES 90° UNLESS STATED OTHERWISE.

ALL DISTANCES MEASURED FROM OUTSIDE FACE OF WALLS.



1:200 @A3 0 2.5 5 7.5 10 SECOND FLOOR PLAN

SHEET 6 OF 7 SHEETS

THE BOUNDARIES OF THE LOTS OR PARTS OF THE LOTS WHICH ARE BUILDINGS SHOWN ON THE STRATA PLAN ARE THE INNER SURFACES OF THE WALLS, THE UPPER SURFACE OF THE FLOOR AND THE UNDER SURFACE OF THE CEILING, UNDER SECTION 3(2)(a) OF THE STRATA TITLES ACT 1985.

AND, WHERE APPLICABLE,

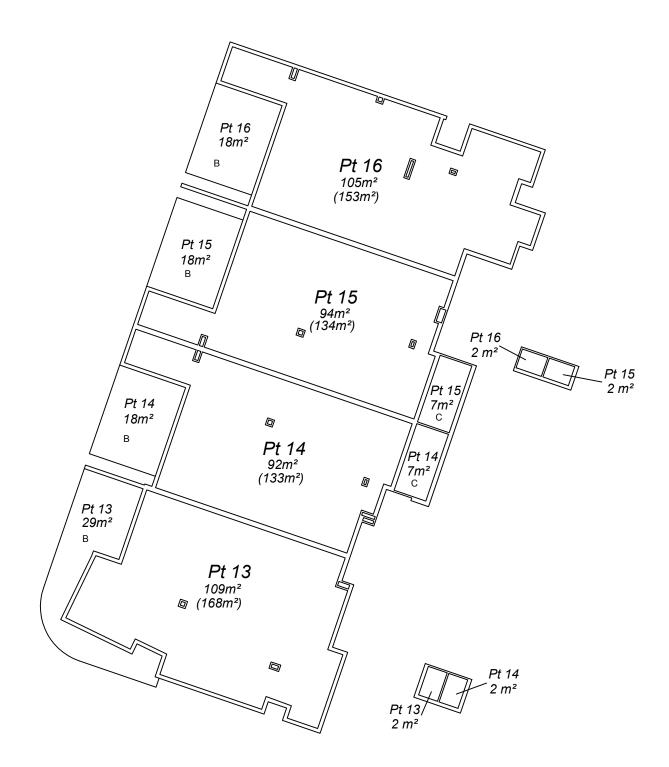
THE BOUNDARIES OF THE PART LOTS WHICH ARE BALCONIES (B) AND COURTYARDS (C) ARE THE INNER SURFACE OF THE WALLS AND EDGE OF CONCRETE WHERE APPLICABLE.

THE STRATUM OF THE BALCONIES (B) EXTENDS FROM THE UPPER SURFACE OF THE BALCONY FLOOR TO THE PROLONGATION OF THE UNDERSIDE OF THE CEILING OF THEIR RESPECTIVE ADJOINING PART LOT, EXCEPT WHERE COVERED.

THE STRATUM OF THE COURTYARDS (C) EXTENDS FROM THE UPPER SURFACE OF THE COURTYARD FLOOR TO THE PROLONGATION OF THE UNDERSIDE OF THE CEILING OF THEIR RESPECTIVE ADJOINING PART LOT, EXCEPT WHERE COVERED.

ALL ANGLES 90° UNLESS STATED OTHERWISE.

ALL DISTANCES MEASURED FROM OUTSIDE FACE OF WALLS.





SHEET 7 OF 7 SHEETS

THE BOUNDARIES OF THE LOTS OR PARTS OF THE LOTS WHICH ARE BUILDINGS SHOWN ON THE STRATA PLAN ARE THE INNER SURFACES OF THE WALLS, THE UPPER SURFACE OF THE FLOOR AND THE UNDER SURFACE OF THE CEILING, UNDER SECTION 3(2)(a) OF THE STRATA TITLES ACT 1985.

AND, WHERE APPLICABLE,

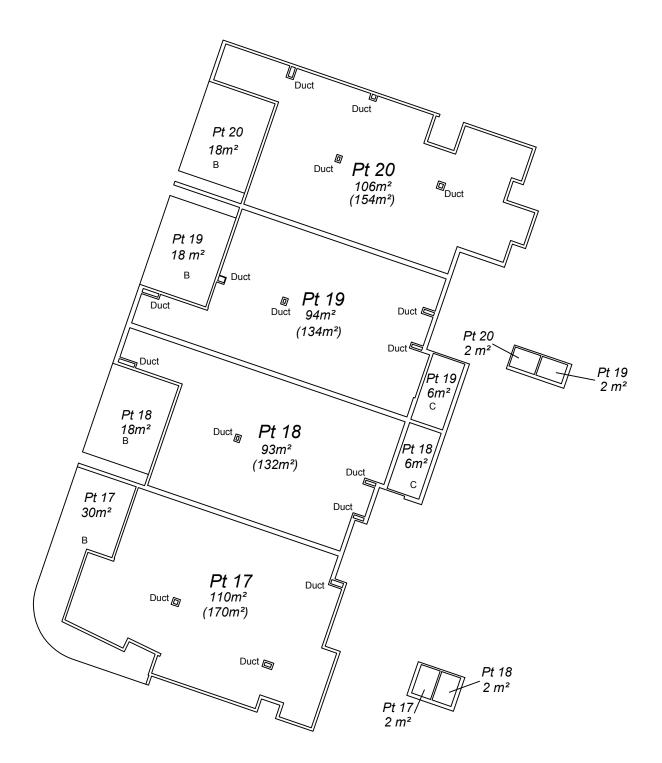
THE BOUNDARIES OF THE PART LOTS WHICH ARE BALCONIES (B) AND COURTYARDS (C) ARE THE INNER SURFACE OF THE WALLS AND EDGE OF CONCRETE WHERE APPLICABLE.

THE STRATUM OF THE BALCONIES (B) EXTENDS FROM THE UPPER SURFACE OF THE BALCONY FLOOR TO THE PROLONGATION OF THE UNDERSIDE OF THE CEILING OF THEIR RESPECTIVE ADJOINING PART LOT, EXCEPT WHERE COVERED.

THE STRATUM OF THE COURTYARDS (C) EXTENDS FROM THE UPPER SURFACE OF THE COURTYARD FLOOR TO THE PROLONGATION OF THE UNDERSIDE OF THE CEILING OF THEIR RESPECTIVE ADJOINING PART LOT, EXCEPT WHERE COVERED.

ALL ANGLES 90° UNLESS STATED OTHERWISE.

ALL DISTANCES MEASURED FROM OUTSIDE FACE OF WALLS.



1:200 @A3 0 2.5 5 7.5 10 FOURTH FLOOR PLAN