Plan Information

Tenure Type	Freehold Strata	
Plan Type	Survey-Strata Plan	
Plan Purpose	Subdivision	

Plan Heading

Lot 714 on Deposited Plan 42996

Strata Scheme Details

Scheme Name	24 Surrey Road, Rivervale
Lodgement of scheme by-laws	No

Parcel Address

24 & 26 SURREY ROAD, RIVERVALE

Locality and Local Government

Locality	RIVERVALE
Local Government	CITY OF BELMONT

Planning Approval

Planning Authority	WAPC
Reference	815-04

Roads

Private Road or Private Right of Way Acquired	No
Road Closure Action	No
New Road or Road Extenstion Created	No
Road Name Approval Exemption	No

Survey Details

Survey Method	Conventional Survey
Field Records	96282
Declared as Special Survey Area	No

Survey Certificate - Regulation 54

I hereby certify that this plan is accurate and is a correct representation of the:

(a) * survey; and/or
(b) * calculations and measurements;
[* delete if inapplicable]
undertaken for the purposes of this plan and that it complies with the relevant written law(s) in relation to which it is lodged.

Date Licensed Surveyor

Survey Organisation

Name	LANDGATE
Address	MIDLAND 6056
Phone	9273 7373
Fax	9273 7666
Email	PlanReformProjectEnquiries@landgate.wa.gov.au
Reference	Example 12

Former Tenure

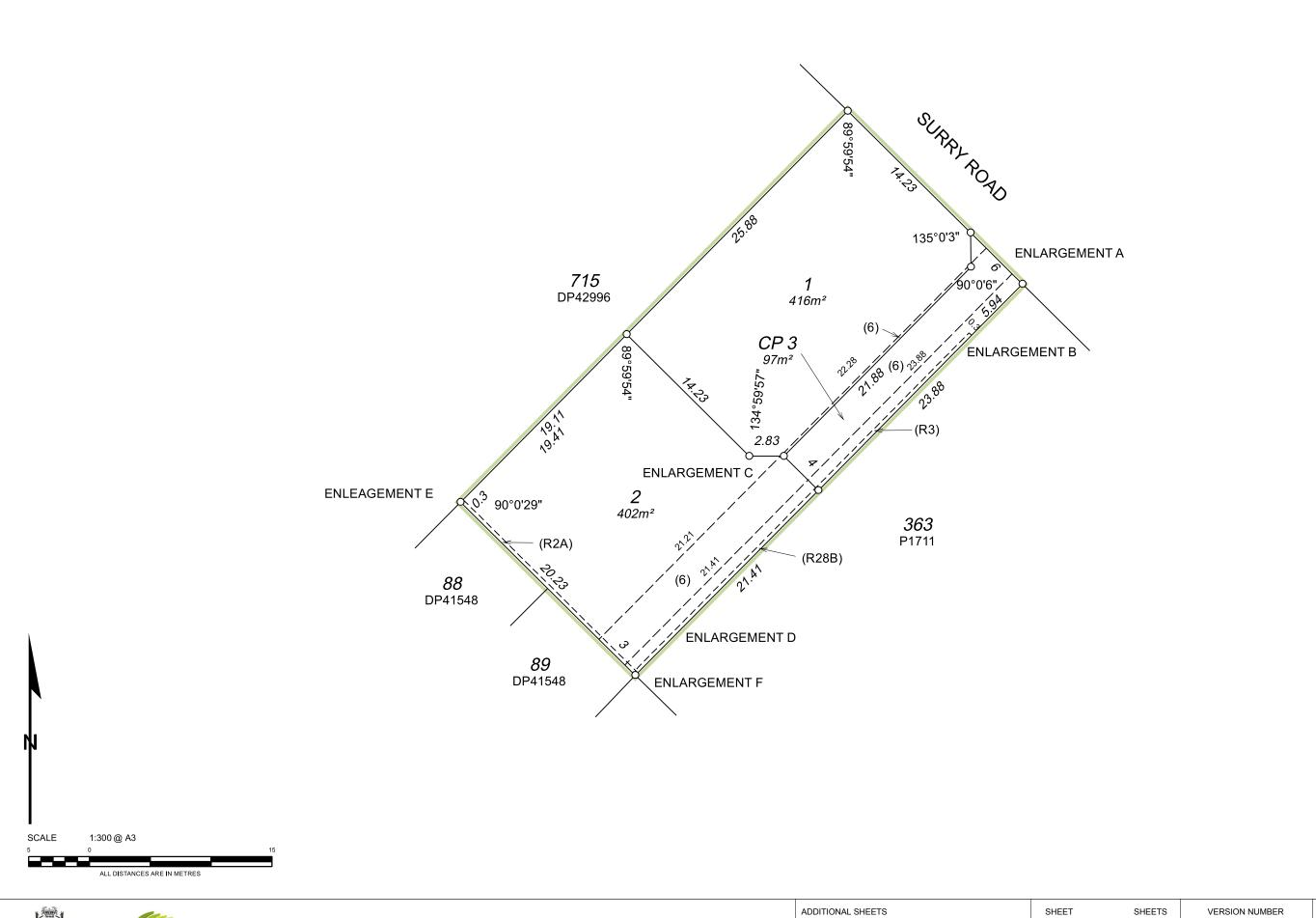
New Lot / Land	Parent Plan Number	Parent Lot Number	Title Reference	Parent Subject Land Description
1-2, CP3	DP42996	LOT 714	Vol. 2577 Fol. 518	

Former Tenure Interests

Subject	Purpose	Statutory Reference	Origin	Land Burdened	Benefit To	Comments
(6)	EASEMENT (Sewerage)	SEC. 167 OF THE P&D ACT 2005, REG. 33 (B)	DP 38790	LOT(S) 1-2, CP3	WATER CORPORATION	
(R2A)	EASEMENT (Party Wall Rights)	SEC. 136C OF THE TLA 1893	DP42996	LOT 2	Lots on other plan(s) D93184: 152	
(R28B)	EASEMENT (Party Wall Rights)	SEC. 136C OF THE TLA 1893	DP42996	LOT 2	Lots on other plan(s) P1711: 363	
(R3)	EASEMENT (Party Wall Rights)	SEC. 136C OF THE TLA 1893	DP42996	LOT CP3	Lots on other plan(s) P1711: 363	











ENDORSEMENT SHEET

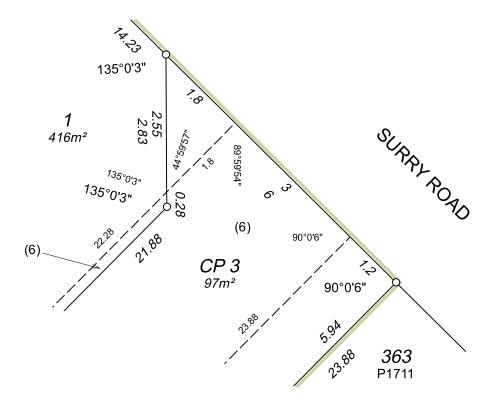
SHEET OF

4

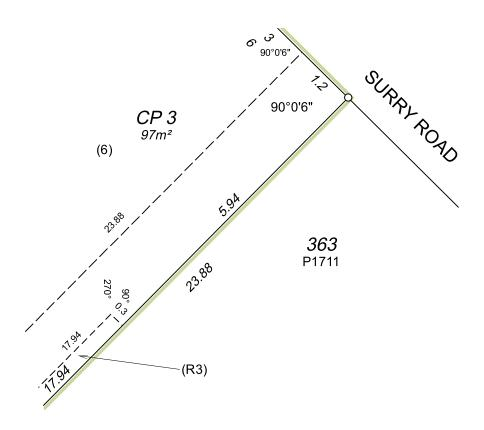
VERSION NUMBE

SURVEY-STRATA PLAN EXAMPLE 12

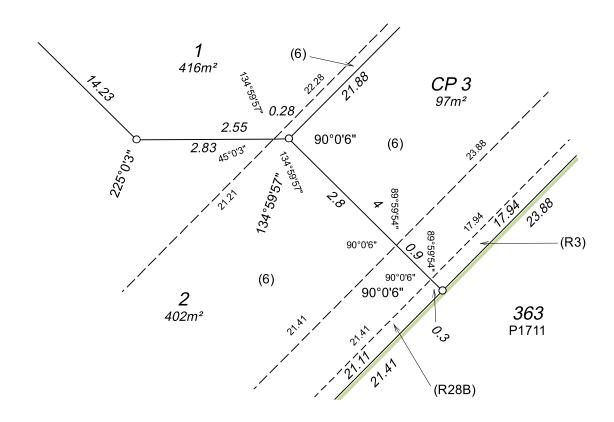
Enlargement A



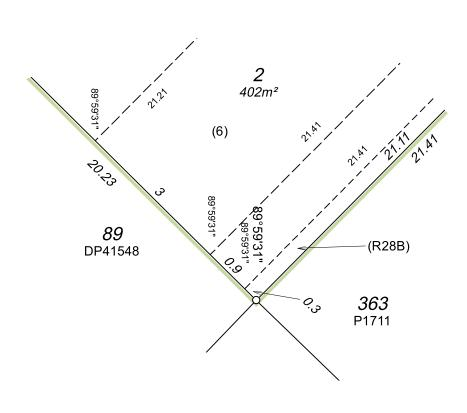
Enlargement B



ENLARGEMENT C



Enlargement D







ADDITIONAL SHEETS **ENDORSEMENT SHEET**

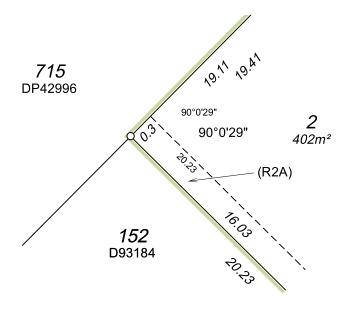
SHEETS SHEET 3 OF

4

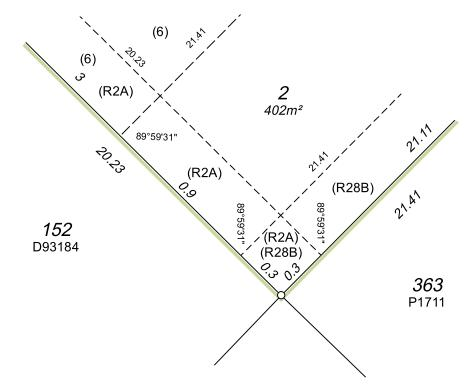
VERSION NUMBER

SURVEY-STRATA PLAN EXAMPLE 12

Enleagement E



Enlargement F







SHEETS

4