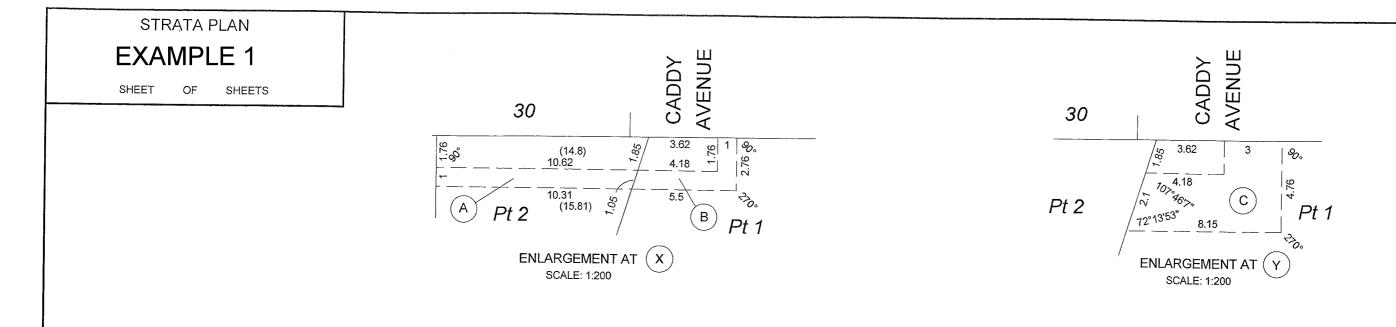
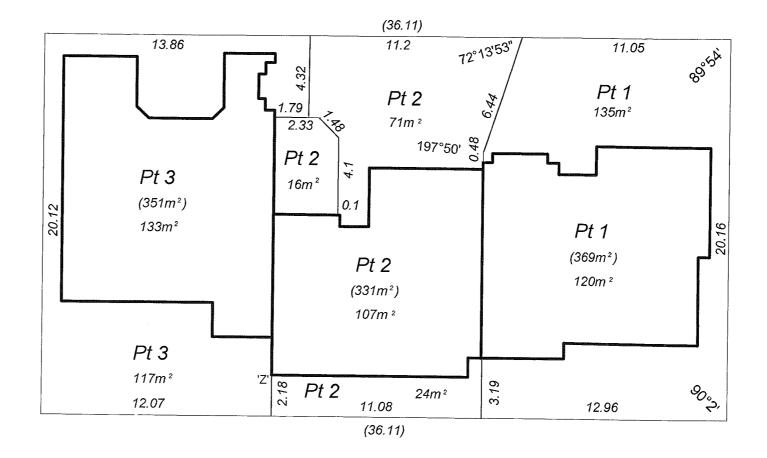
											DATE	
			LOT XXX	TOTAL AREA XXX	FLOORS XXX	SHEETS XXX		VER.	AMENDMENT	AUTHORISED BY	DATE	
EXAMPLE 1			XXX XXX	XXX XXX	XXX XXX	XXX XXX						
SHEET OF SHEETS			XXX	XXX	XXX	XXX						
TENURE TYPE Freehold				-	-	-						
PLAN OF												
CERTIFICATE OF TITLE												
LOCAL GOVERNMENT	SEE SHEET 2 FOR EASEMENTS DIMENSIONS AND ENLARGEMENTS											
FIELD RECORD	30 ≿ ⊐											
NAME OF SCHEME					P 1564				CADDY AVENUE			
			1.16	1.17	0.95 0.96				AVE			
ADDRESS OF PARCEL	SEE ENLGT. (X) SEE ENLGT.											
			1.02	Ling.				/		I		
SCHEME BY-LAWS YES NO				Ľ	ļĹ		<u> </u>					
SURVEY CERTIFICATE - Regulation 54				Ľ				/	1.5 balcol	ny		
hereby certify that this plan is accurate and is a correct representation of the -								/	0.99			
 (a) *Survey; and /or (b) *Calculations from measurements recorded in the field 								P				
records, I* delete if inapplicable]			11							00		
undertaken for the purposes of this plan and that it complies with the relevant written law(s) in relation to						1			1.01 D 5	1106		
which it is lodged.		(P 4413 SP 43477)	ſ <u></u>					1.61	 N-		
LICENSED SURVEYOR DATE			1.02	~								
EXAMINED						F			1.59			
DATE												
ENDORSEMENT CERTIFICATE WAPS Ref: Strata Titles Act 1985 - Section 15(4)												
CERTIFICATE ENDORSING STRATA PLAN OR AMENDMENT OF A STRATA PLAN BY WESTERN AUSTRALIAN PLANNING COMMISSION			Λ									
AMENDMENT OF A TRATA PLAN BY WESTERN AUSTRALIAN PLANNING COMMISSION			4828 14	31 4			5		6 7			
It is hereby certified that the beconditional approval of the subdivision has been granted by the Western Australian Planning Commission pursuant to section 15(4) of the Strata			D 570	08								
Titles Act 1985.					D				51106			
	LOCATION PLAN											
FOR THE WESTERN AUSTRALIAN PLANNING COMMISSION DATE	SCALE: 1:200 @A3											
IN ORDER FOR DEALINGS												
SUBJECT TO	METRES											
	INTERESTS AND NOTIFICATIONS											
FOR REGISTRAR OF TITLES DATE		SUBJECT	PURPOSE		ATUTORY REFE		ORIGIN	LAND BUF	RDENED BENEFIT TO CON	IMENTS		
PLAN APPROVED												
INSPECTOR OF PLANS AND SURVEYS DATE (S. 18 Licensed Surveyors Act 1909)		(A)	EASEMENT	9E0	TION 136C OF T	HETIA	THIS PLAN	LOT 2	LOT 3			
REGISTERED	1 Section 4	B	(RIGHT OF FOOTW EASEMENT	IAY)	TION 136C OF T							
APP LIC ATION		С	(RIGHT OF FOOTW	/AY)			THIS PLAN					
	GOVERNMENT OF Landgate	gate										
DATE REGISTRAR OF TITLES SEAL	HELD BY LANDGATE IN DIGITAL FORMAT ONLY											





UNDER SCHEDULE 2A, CLAUSE 3AB OF THE STRATA TITLES ACT 1985, THE BOUNDARIES OF THE LOTS OR PARTS OF THE LOTS WHICH ARE BUILDINGS SHOWN ON THE STRATA PLAN ARE THE EXTERNAL SURFACES OF THOSE BUILDINGS.

WHERE 2 LOTS HAVE A COMMON OR PARTY WALL OR HAVE BUILDINGS ON THEM WHICH ARE JOINED, THE CENTRE PLANE OF THAT WALL OR THE PLANE ON WHICH THEY ARE JOINED, IS THE BOUNDARY.

THE STRATUM OF THE PART LOTS EXTERNAL TO THE BUILDING (EXCLUDING BALCONY PART LOTS) EXTENDS BETWEEN 5 METRES BELOW AND 10 METRES ABOVE THE UPPER SURFACE LEVEL OF THE LOWEST GROUND FLOOR OF THE BUILDING ON THE RESPECTIVE LOTS, EXCEPT WHERE COVERED.

ALL DIMENSIONS FROM THE BUILDINGS ARE FROM THE EXTERNAL FACE OF WALLS

ANGLES TO PART LOTS OUTSIDE OF THE BUILDINGS ARE 90° OR 135° UNLESS SHOWN OTHERWISE.

GROUND FLOOR PLAN

SCALE: 1:200@A3



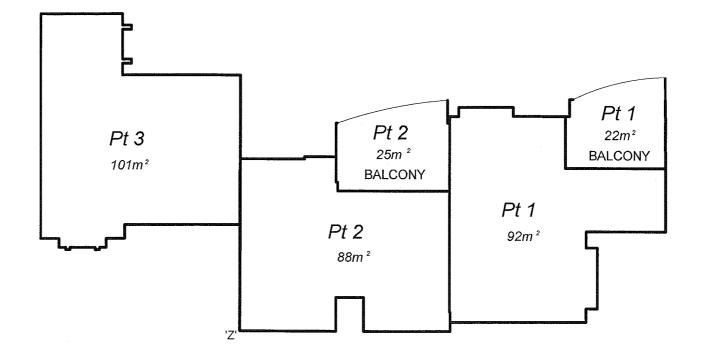
FOR OTHER PARTS OF LOTS 1, 2 & 3 SEE SHEET 3 OF 3 SHEETS

'Z' - DENOTES COMMON POINT OF OVERLAY OF FLOOR PLANS.

STRATA PLAN

EXAMPLE 1

SHEET OF SHEETS



UNDER SCHEDULE 2A, CLAUSE 3AB OF THE STRATA TITLES ACT 1985, THE BOUNDARIES OF THE LOTS OR PARTS OF THE LOTS WHICH ARE BUILDINGS SHOWN ON THE STRATA PLAN ARE THE EXTERNAL SURFACES OF THOSE BUILDINGS.

WHERE 2 LOTS HAVE A COMMON OR PARTY WALL OR HAVE BUILDINGS ON THEM WHICH ARE JOINED, THE CENTRE PLANE OF THAT WALL OR THE PLANE ON WHICH THEY ARE JOINED, IS THE BOUNDARY.

THE BOUNDARIES OF THE PART LOTS WHICH ARE BALCONIES ARE THE EXTERNAL SURFACES OF THE BUILDING WALLS, THE EXTERNAL SURFACES OF THE BALCONY WALLS AND THE EDGE OF THE CONCRETE SLAB.

THE STRATUM OF THE BALCONIES EXTENDS FROM THE UPPER SURFACE OF THEIR FLOOR TO THE UPPER SURFACE OF THEIR CEILING.

FIRST FLOOR PLAN

SCALE: 1:200@A3

'Z' - DENOTES COMMON POINT OF OVERLAY OF FLOOR PLANS.

