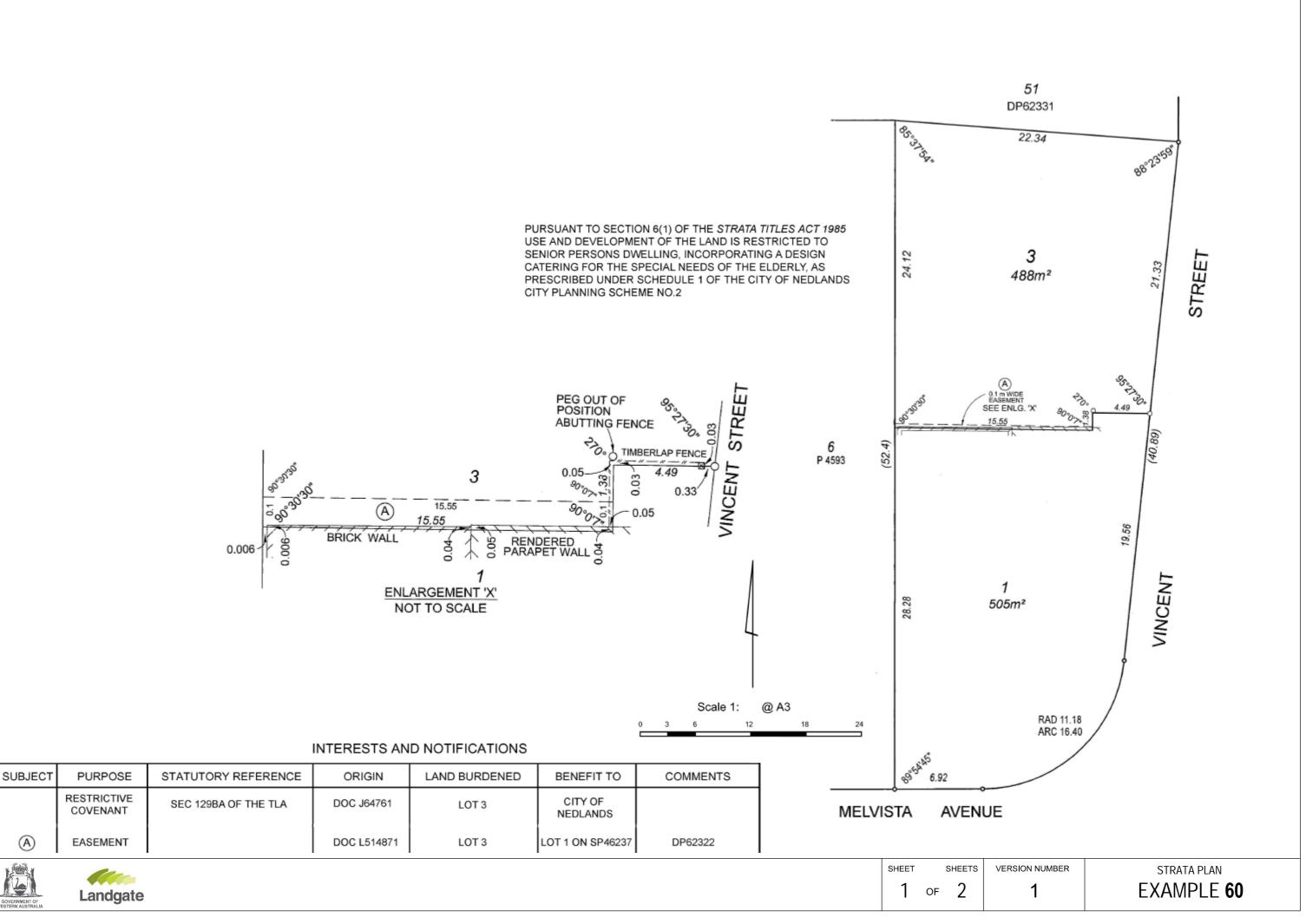
Tenure Type Plan Type Plan Purpose Revised Parent Tenure	Freehold				
Plan Purpose			Field Record	115326	
	Survey-Strata Plan		Declared as Special Survey Area	No	
Revised Parent Tenure	Removal of CP from the Parce	I - Type 2	,		
	1		Survey and Plan Notation	on	
LOT 52 ON DEPOSITED PL	AN 62331			ED INTO LOT 51 ON DEPOSITED	
Strata Scheme Details			PLAN 62331 AND NO LONGE STRATA TITLES SCHEME.	K FUKINS PAKT UF THIS	
Scheme Name	81 MELVISTA AVENUE N	IEDLANDS			
Lodgement of scheme	NO				
by-laws	I		Survey Certificate - Reg	gulation 54	
Parcel Address					
81 MELVISTA AVENUE NE	EDLANDS WA 6009		ı, hereby certify that this plan is	accurate and is a correct representation	on of the -
Locality and Local Gove	ornmont		(a) survey; and		
Locality	NEDLANDS			surements recorded in the field record of this plan and that it complies with th	
			written law(s) in relation to wl		erelevant
Local Government	CITY OF NEDLANDS				
Dian Evening d				1	
Plan Examined		Date	Licensed Surveyor	Da	ate
Examined		Date	Survey Organisation		
Planning Approval			Name	Ххх	
Planning Approve Required	WAPC		Address	Xxx	
Reference	37254		Phone	Ххх	
	I		Fax	Ххх	
			Email	Ххх	
Delegated under S. 16 P&D A	Act 2005	Date	Reference	Ххх	
For Registrar of Titles Plan Approved		Date			
Plan Approved		I			
For Registrar of Titles Plan Approved Inspector of Plans and Surve	ys	Date			
Plan Approved	ys	I			
Plan Approved	ys	I			
Plan Approved Inspector of Plans and Survey Registered	ys	I			
Plan Approved Inspector of Plans and Survey Registered	ys	I			

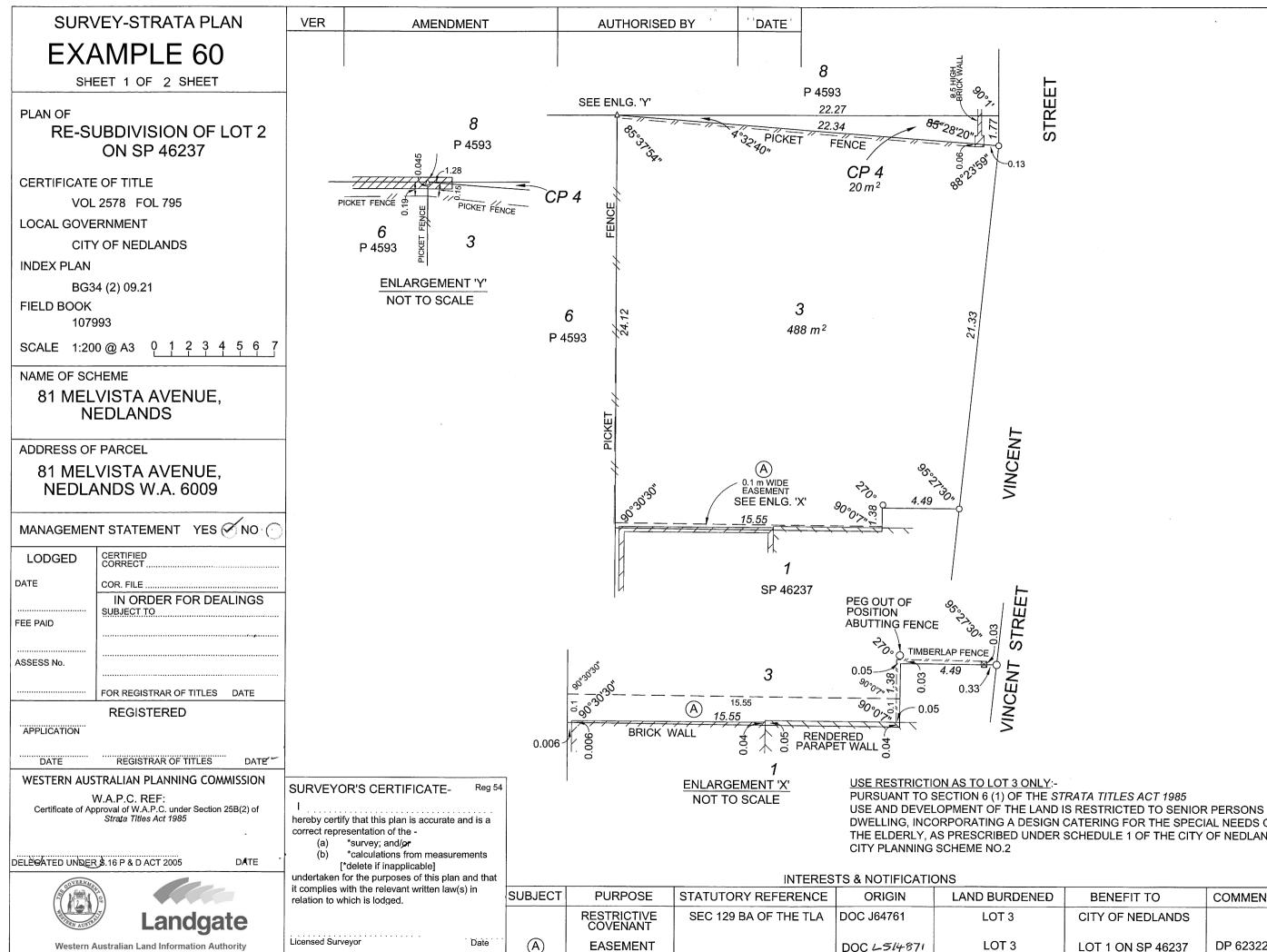




SHEET	SHEETS	VERSION NUMBER	SURVEY-STRATA PLAN
1	of 2	1	EXAMPLE 60







BENEFIT TO	COMMENTS
CITY OF NEDLANDS	
LOT 1 ON SP 46237	DP 62322

DWELLING, INCORPORATING A DESIGN CATERING FOR THE SPECIAL NEEDS OF THE ELDERLY, AS PRESCRIBED UNDER SCHEDULE 1 OF THE CITY OF NEDLANDS

EXAMPLE 60

FORM 3

ANNEXURE OF SURVEY-STRATA PLAN No.							
	DULE OF UNIT			OFFICE USE ONLY CURRENT Cs. of TITLE			
LOT. No.	UNIT ENTITLEMENT	VOL.	FOL.	LOT NO.	UNIT ENTITLEMENT	VOL.	FOL.
1	51	2578	794	CP 4	Common property		
2	Now re-subdivided						
3	49	2757	958	Aggregate	100		

DESCRIPTION OF PARCEL

RE-SUBDIVISION OF LOT 2 ON SURVEY-STRATA PLAN CERTIFICATE OF TITLE VOLUME 2578 FOLIO 795. ADDRESS: No. 81 MELVISTA AVENUE, NEDLANDS WA 6009.

CERTIFICATE OF LICENSED VALUER SURVEY-STRATA

I, PAUL A. SMITH, being a Licensed Valuer licensed under the *Land Valuers Licensing Act 1978* certify that the unit entitlement of each lot (in this certificate, excluding any common property lots), as stated in the schedule bears in relation to the aggregate unit entitlement of all lots delineated on the plan a proportion not greater than 5 per cent more or 5 per cent less than the proportion that the value (as that term is defined in section 14(2a) of the Strata titles act 1985) of that lot bears to the aggregate value of all the lots delineated on the plan.



Signed

đ

EXAMPLE 60

FORM 6

Strata Titles Act 1985

Sections 8A(e), 22(2)

SURVEY-STRATA PLAN No.

DESCRIPTION OF PARCEL

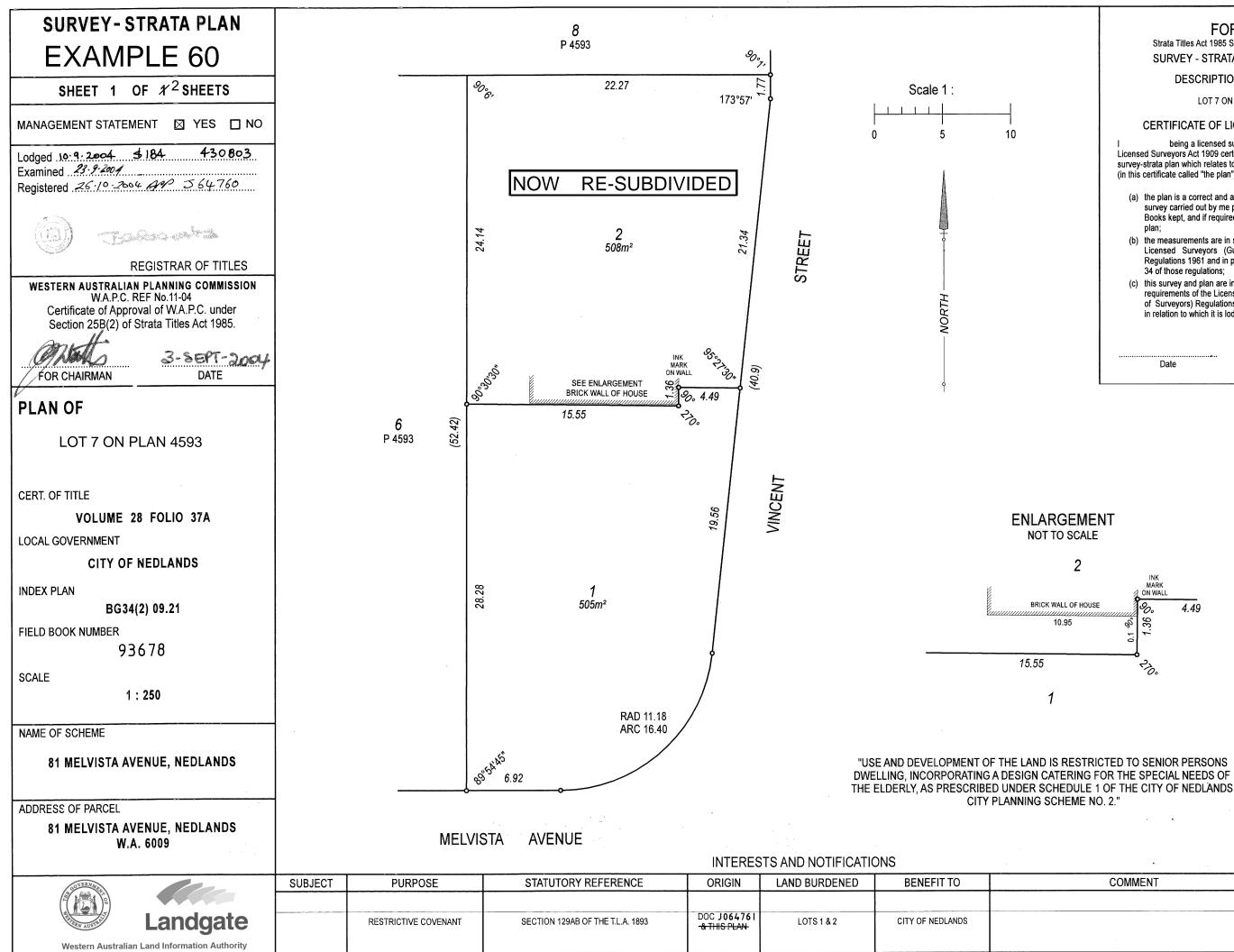
RE-SUBDIVISION OF LOT 2 ON SP

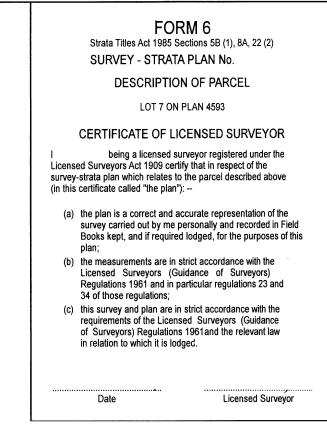
CERTIFICATE OF LICENSED SURVEYOR

I..... being a licensed surveyor registered under the *Licensed Surveyors Act 1909*, certify that the survey-strata plan which relates to the parcel described above —

- (a) is a plan of re-subdivision; and

Licensed Surveyor Date






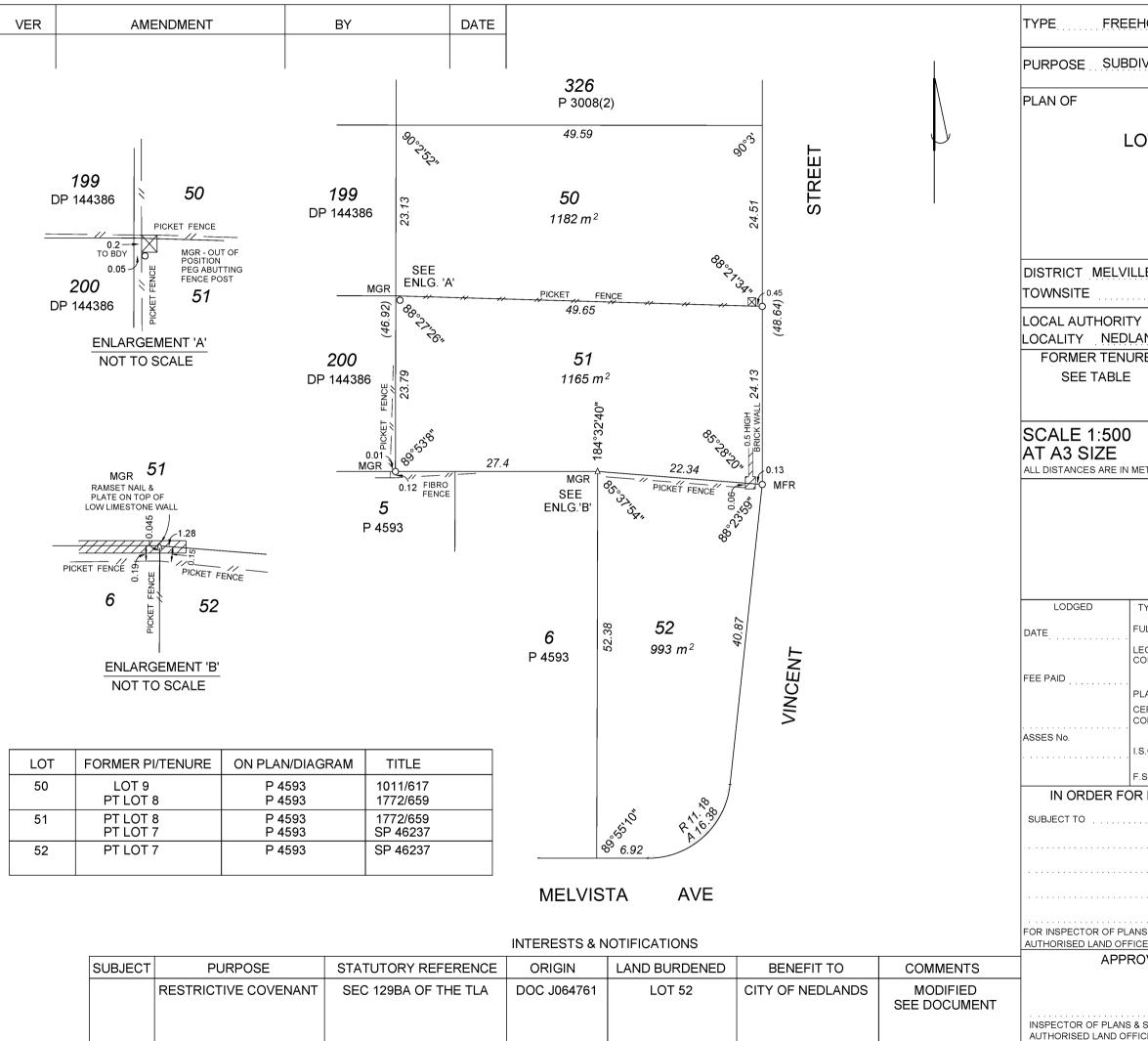
F	0	R	Μ	8	

SCHEDULE OF DEALINGS ON STRATA / SURVEY-STRATA PLAN	ANNEXURE OF STRATA / SURVEY STRATA PLAN No				
NatureNumberRe-Subdivision of Lot 2 into Lot 3 & Common Property.ApplicationL514870Common Property Lot 4 is now comprised in Lot 51 on Deposited Plan 62331TransferL514873					
Re-Subdivision of Lot 2 into Lot 3 & Common Property.Application L514870Common Property Lot 4 is now comprised in Lot 51 on Deposited Plan 62331TransferL514873	Dealings registered or recorded on Strata / Survey-Strata Plan		Instrumer		
Common Property Lot 4 is now comprised in Lot 51 on Deposited Plan 62331 Transfer L514873	·	Nature	Number		
	Re-Subdivision of Lot 2 into Lot 3 & Common Property.	Application	L514870		
The Survey for the within Strata Scheme is now Lot 52 in Deposited Plan 62331 Application L514875	Common Property Lot 4 is now comprised in Lot 51 on Deposited Plan 62331	Transfer	L514873		
	The Survey for the within Strata Scheme is now Lot 52 in Deposited Plan 62331	Application	L514875	ĺ	
				T	
				1	
				T	
				+	
				╞	
			 	$\frac{1}{1}$	
				┢	
				┢	
				_	
				-	
			-		

Note. Entries may be affected by subsequent endorsements.

.....





		_
HOLD		
IVISION		
		_
OTS 50, 51 AN	D 52	
		S.S.A. NO
LE SUB (SWAN)	FILE	
	NDS	
ANDS	· · · · · · · · · · · · · · · · · · ·	
RE C INDEX BG34		FIELD BOOK 107993
		107993
0 5	10 15 20 25	30
ETRES		
TYPE OF VALIDATION ULL AUDIT	SURVEYOR'S CERTIFI I hereby certify that this plan is correct representation of the - (a) *survey; and/or (b) *calculations fror [*delete if inappli undertaken for the purposes of it complies with the relevant w relation to which is lodged.	accurate and is a n measurements cable] of this plan and that
OMPONENT	APPROVED WESTERN AUS PLANNING COM	BY TRALIAN
ORRECT	FILE 137254	
S.C		
.s.c. R DEALINGS	DELEGATED UNDER S.16 P & D DATE	
	A COVBRNAR	m
	La	ndgate
	Western Australian Land Inf	ormation Authority
NS & SURVEYS DATE CER	DEPOSITED	PLAN
OVED	EXAMPL	E 60
SURVEYS DATE		OF 1 VERSION 1